DISTRICT COUNCIL
+
PLANNING BOARD

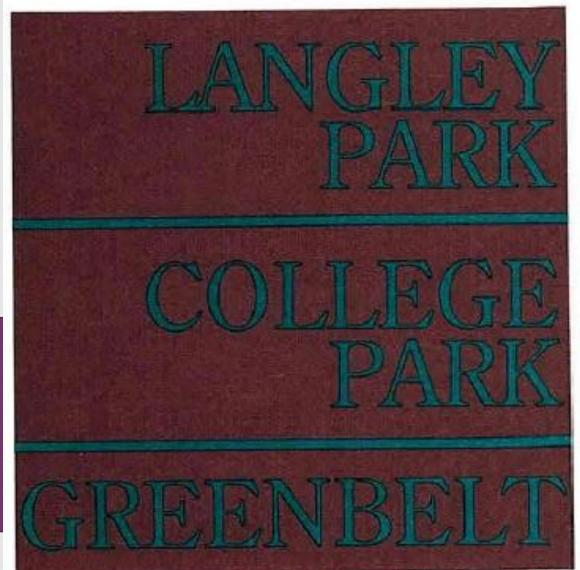
JOINT PUBLIC HEARING

Minor Plan Amendment and Sectional Map Amendment

THE MARYLAND-NATIONAL CAPITAL PARK AND PLANNING COMMISSION Prince George's County Planning Department

APPROVED MASTER PLAN OCTOBER 1989

ADOPTED SECTIONAL MAP AMENDMENT MAY 1990



PLANNING AREAS 65,66,67



Agenda

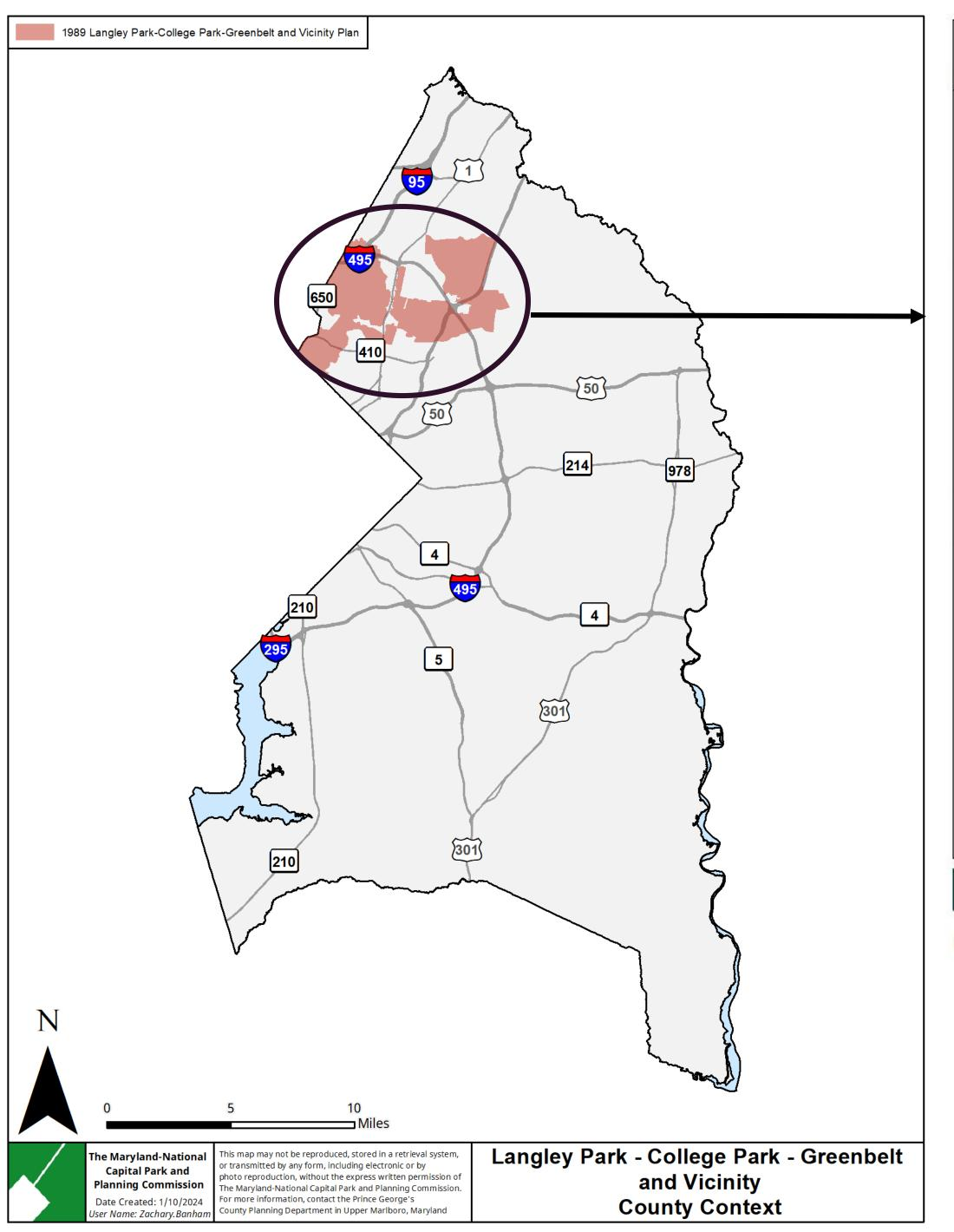
O1. — O2. — O3. — O4. — O5. —

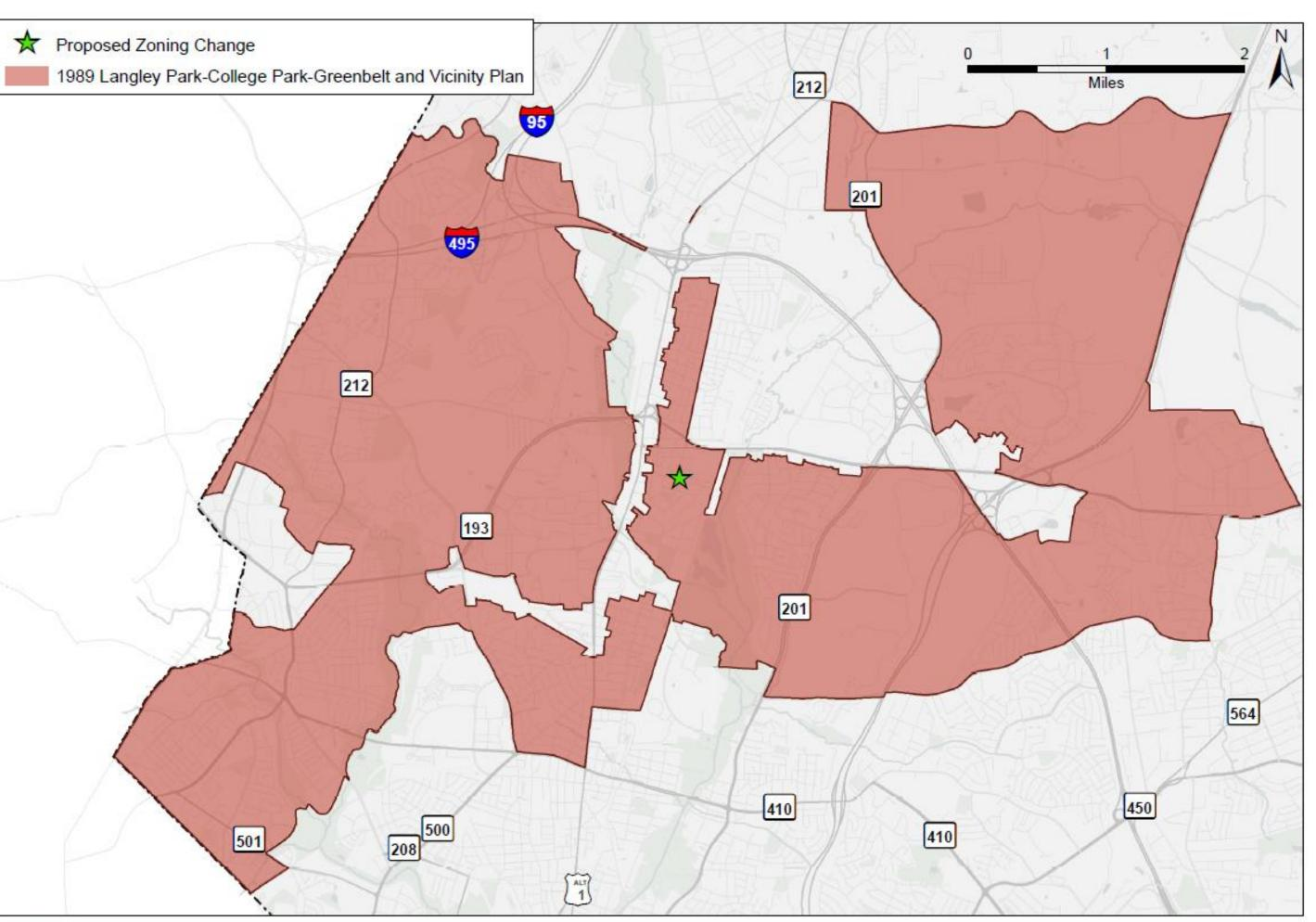
Minor Plan Amendment Boundary Purpose Sectional Map Amendment Schedule

1989 Langley Park-College Park-Greenbelt and Vicinity Plai **[50]** Langley Park - College Park - Greenbelt nis map may not be reproduced, stored in a retrieval system, ne Maryland-Nationa r transmitted by any form, including electronic or by **Capital Park and** photo reproduction, without the express written permission of and Vicinity Planning Commission The Maryland-National Capital Park and Planning Commission. or more information, contact the Prince George's **County Context** Date Created: 1/10/2024 County Planning Department in Upper Marlboro, Maryland ser Name: Zachary.Banhai

What is a minor plan amendment?

- Revision to an existing master or sector plan that is small in area and addresses specific public planning objectives
- Does not make changes requiring major transportation or public facilities analyses





M-NCPPC

1989 Langley Park-College Park-Greenbelt and Vicinity Master Plan Active Plan Area

PLAN AREA



Proposed Zoning Change (CGO to CN)

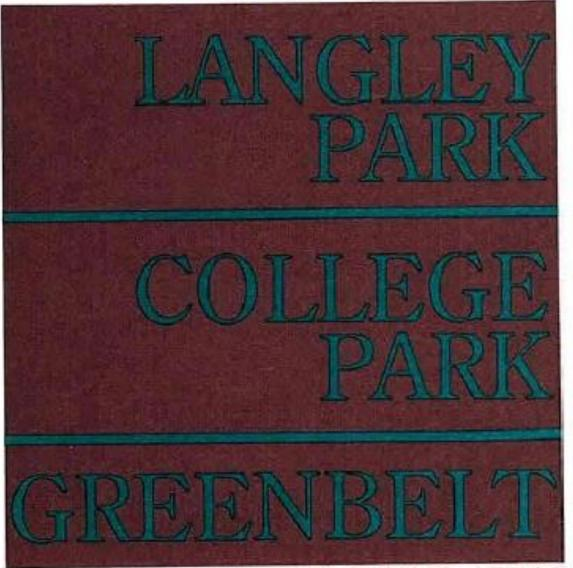
Proposed Zoning Change (CGO to CN)

Study Area

- 1 Berwyn Rd, College Park, MD
- 2 Nine Parcels
- 3 1.41 Acres
- Zoned Commercial, General and Office
- Primary Uses: Retail, Restaurant, Residential, Personal Services

APPROVED MASTER PLAN OCTOBER 1989

ADOPTED SECTIONAL MAP AMENDMENT MAY 1990



PLANNING AREAS 65,66,67

Plan Amendment Purpose





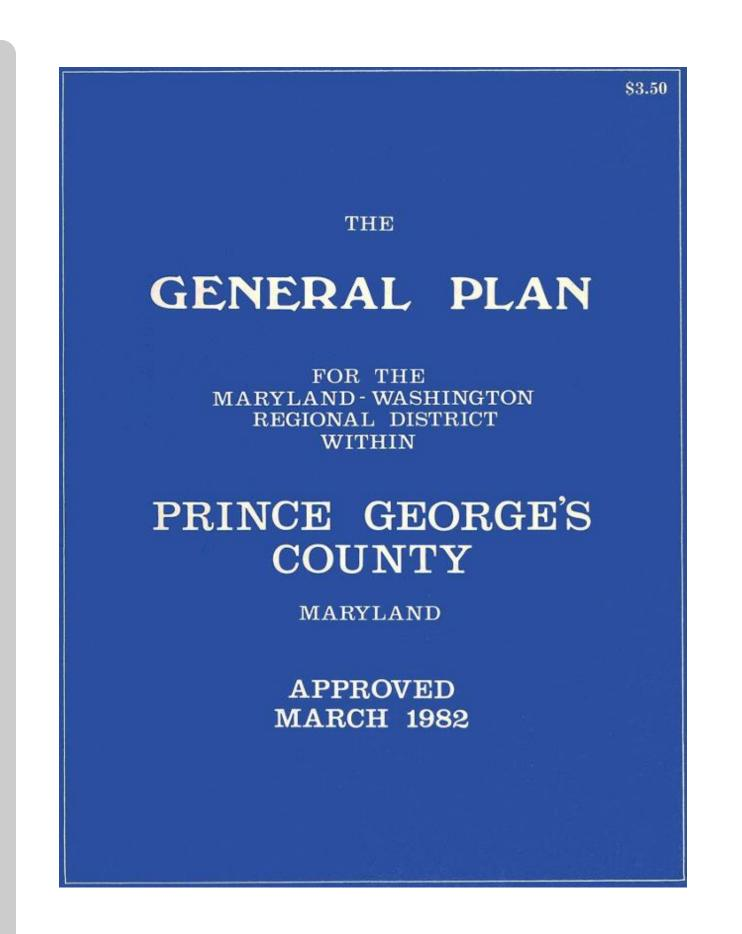


MINOR PLAN AMENDMENTS 1-9

Centers: 1982 General Plan vs. Plan 2035

1982 General Plan Center Classifications

Neighborhood Activity Center
Rural Activity Center
Village Activity Center
Community Activity Center
Major Community Activity Center
Town Center



MINOR PLAN AMENDMENTS 1-9

Centers: 1982 General Plan vs. Plan 2035

1982 General Plan Center Classifications

Neighborhood Activity Center

Rural Activity Center

Village Activity Center

Community Activity Center

Major Community Activity Center

Town Center

Plan 2035 Center Classifications

Regional Transit District

Local Transit Center

Neighborhood Center

Campus Center

Town Center

MINOR PLAN AMENDMENTS 1-9 CONTD.

Centers: Update Terminology

1989 Master Plan

Activity Center Classifications

Neighborhood Activity Center

Village Activity Center

Community Activity Center

Major Community Activity Center

Proposed Amendments

Focus Areas

Neighborhood Focus Area

Village Focus Area

Community Focus Area

Major Community Focus Area





Proposed Criteria for Neighborhood Focus Areas

- Contains a single property or groups of adjacent properties, totaling I to 2 acres of commercial property.
- Surrounded by residential single-family zoning (RSF).
- Access is provided by Residential Roads.
- Is not located within a historic district or neighborhood conservation overlay.
- Composed of a variety of residential and commercial uses associated with the Commercial Neighborhood zone.

NEIGHBORHOOD FOCUS AREA

MINOR PLAN AMENDMENT 10

MINOR PLAN AMENDMENTS 10-12

New Neighborhood Focus Area

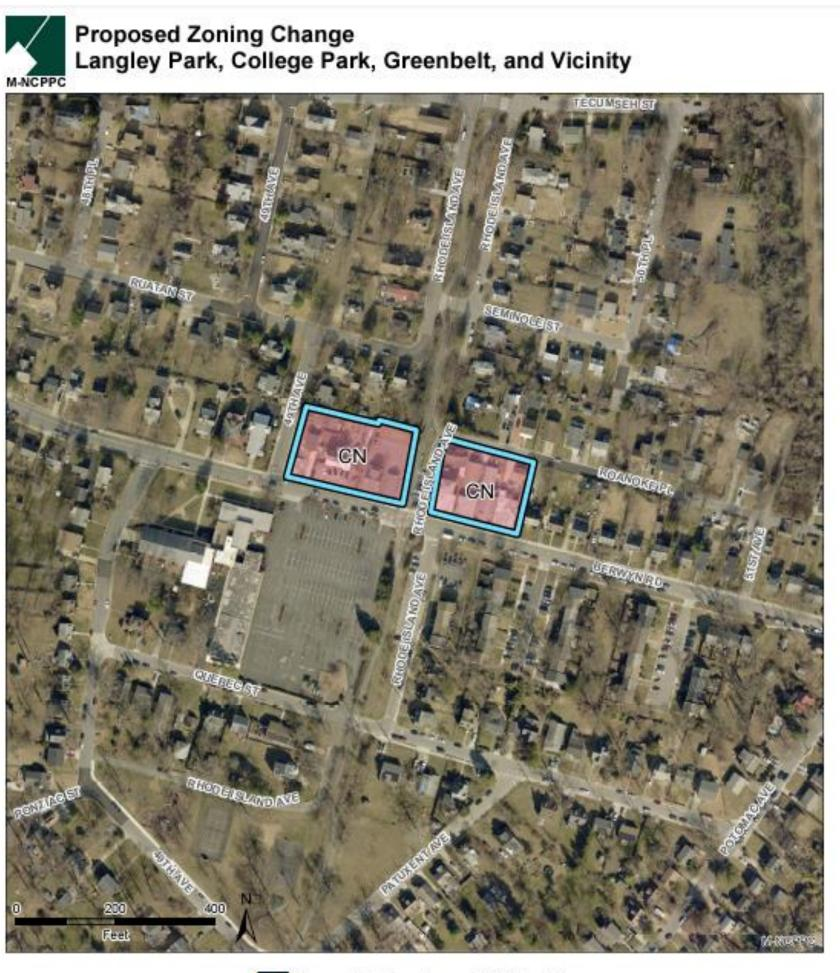
1989 Master Plan Current Focus Area

Focus Areas	Number
Village Focus Areas	6
Community Focus Areas	3
Major Community Focus Areas	2



Proposed Amendments

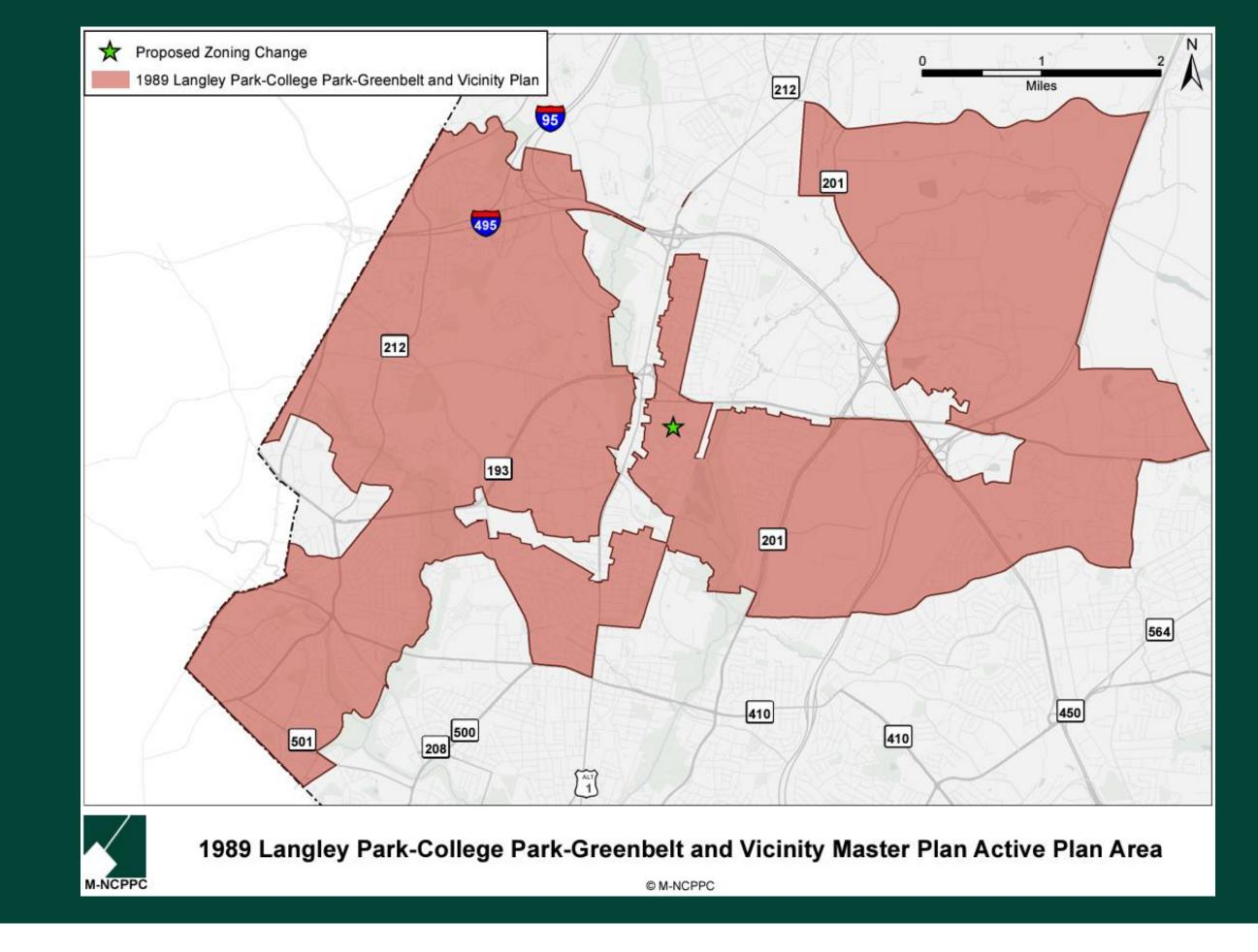
Focus Areas	Number
Neighborhood Focus Area	1
Village Focus Areas	6
Community Focus Areas	3
Major Community Focus Areas	2



Proposed Zoning Change (CGO to CN)

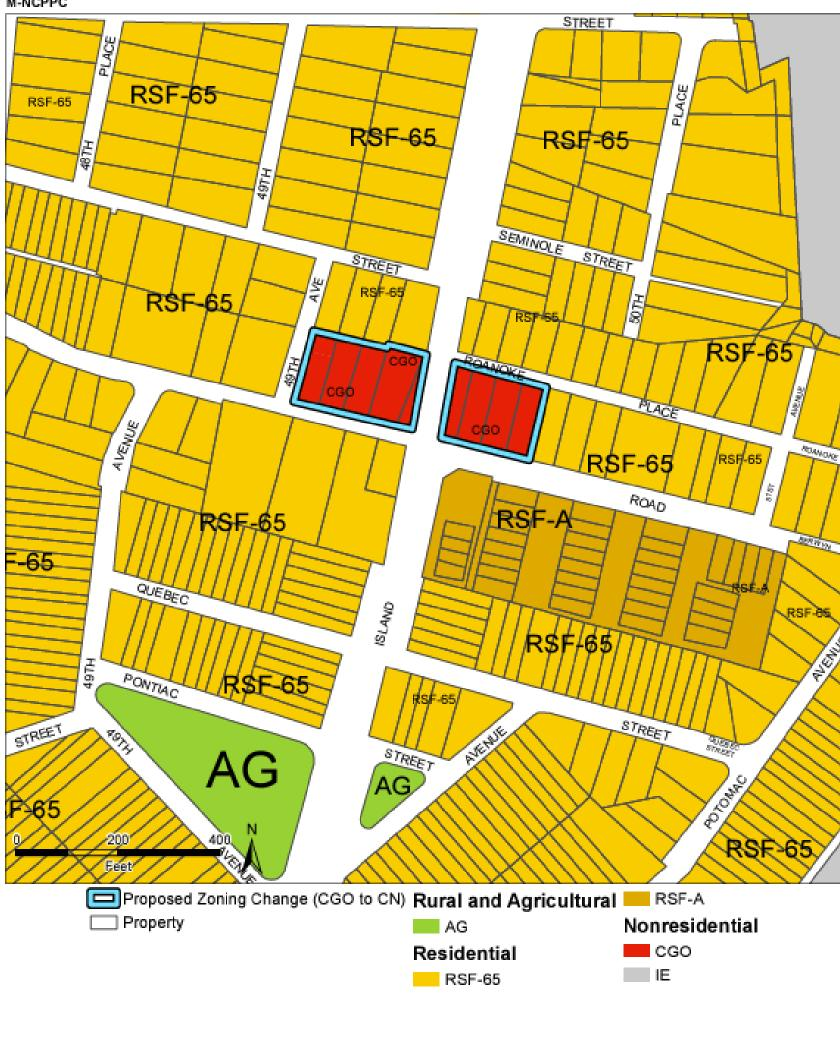
Proposed Zoning Change (CGO to CN)

- Updates zoning to be consistent with the recommendation of the minor plan amendment to the Master Plan.
- One zone change for the Langley Park-College Park-Greenbelt and Vicinity Plan area



SECTIONAL MAP AMENDMENT

Existing Zoning Langley Park, College Park, Greenbelt, and Vicinity



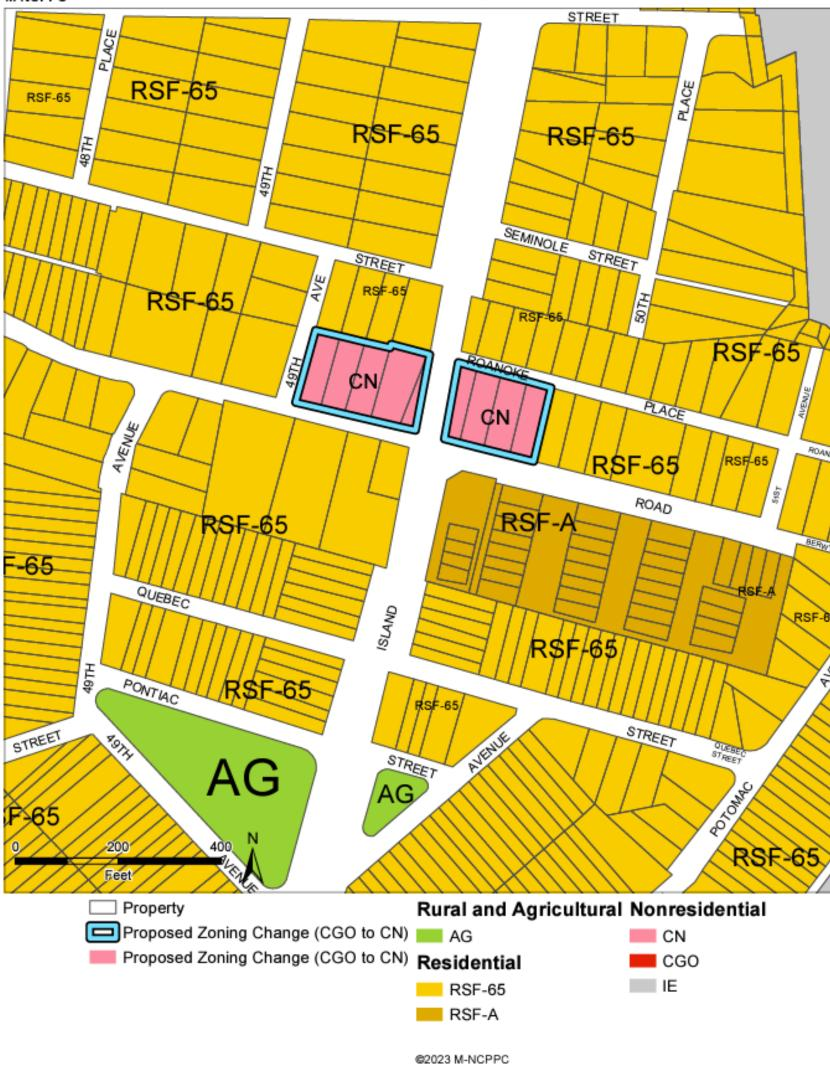
@2023 M-NCPPC

COMPREHENSIVE REZONING CHANGES

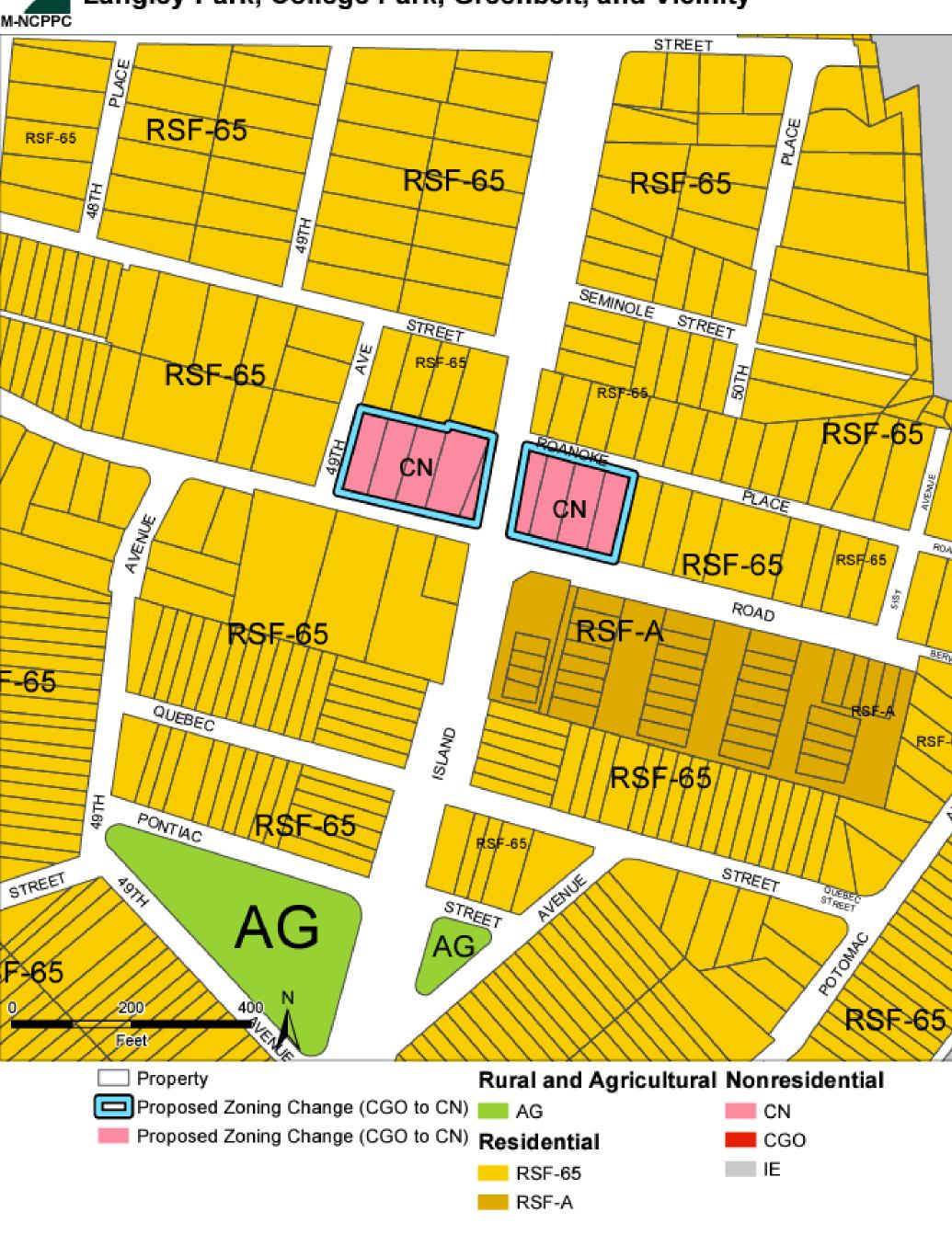
Change	Zoning Change	Acreage
1	CGO to CN	1.41







Proposed Zoning Change Langley Park, College Park, Greenbelt, and Vicinity



Summary

Terminology

Proposes to replace all plan references, including maps and figures, from "Activity Centers" to "Focus Areas".

Proposes adding a neighborhood focus area for parcels outlined in blue.

Zone Change (CGO to CN)

Proposes rezoning parcels outlined in **blue** from Commercial, General and Office (CGO) to Commercial, Neighborhood (CN)

Project Timeline

January – June 2024



Contact Information



Emily Lutz, AICP Planner III

Long Range Planning Section, Community Planning Division emily.lutz@ppd.mncppc.org (301) 952-3253

Follow us @PGPlanningMD













pgplanning.org planpgc2035.org